


Draft Tier 1 Environmental Impact Statement and Preliminary Section 4(f) Evaluation

Executive Summary

March 2019



Federal Aid No. 999-M(161)S ADOT Project No. 999 SW 0 M5180 01P





1

Table of Contents

2	ES1	EXEC	JTIVE SUM	IMARY	ES-1
3		ES1.1	Project Ba	nckground	ES-1
4		ES1.2	Scope of t	his Draft Tier 1 EIS	ES-1
5		ES1.3	Project St	udy Area	ES-4
6		ES1.4	Need for t	he Proposed Facility	ES-6
7		ES1.5	Purpose o	f the Proposed Facility	ES-6
8		ES1.6	Alternative	es Considered	ES-7
9			ES1.6.1	Alternatives Analysis Process	ES-7
10			ES1.6.2	Alternatives Evaluated in this Tier 1 EIS	ES-8
11		ES1.7	Summary	of the Key Environmental Factors	ES-12
12		ES1.8	Agency, T	ribal, and Public Coordination and Outreach	ES-13
13			ES1.8.1	Key Milestones for Coordination and Outreach	ES-13
14			ES1.8.2	Cooperating and Participating Agencies	ES-14
15			ES1.8.3	Tribal Outreach	ES-15
16			ES1.8.4	Continuing Coordination and Outreach	ES-15
17		ES1.9	Recomme	nded Alternative	ES-16
18 19			ES1.9.1	How effectively does each alternative meet the Purpose and Need?	ES-16
20			ES1.9.2	Recommended Alternative Identified	
21			ES1.9.3	Mitigating Potential Impacts	ES-23
22		ES1.10	Next Ste	ps	ES-23



1	Figures
---	---------

	Figure ES-1	Tier 1 versus Tier 2 Level of Detail	ES-2
	Figure ES-2	I-11 Tier 1 EIS Process	ES-3
	Figure ES-3	I-11 Corridor Study Area	ES-5
	Figure ES-4	Build Corridor Alternatives	ES-9
	Figure ES-5	No Build Alternative	ES-11
	Figure ES-6	Tier 1 EIS Decision Steps	ES-16
	Figure ES-7	Economic Centers 2040	ES-19
_	Figure ES-8	Recommended Alternative	ES-22
2 3		Tables	
	Table ES-1	Corridor Options in Each Build Corridor Alternative	ES-8
	Table ES-2	Recommended Alternative	ES-20
	Table ES-2	Recommended Alternative (Continued)	ES-21



1 2		Abbreviations and Acronyms
3	ADOT	Arizona Department of Transportation
4	AGFD	Arizona Game and Fish Department
5	BLM	Bureau of Land Management
6	CAP	Central Arizona Project
7	CFR	Code of Federal Regulations
8	EIS	Environmental Impact Statement
9	FAA	Federal Aviation Administration
10	FAST Act	Fixing America's Surface Transportation Act
11	FHWA	Federal Highway Administration
12	FRA	Federal Railroad Administration
13	1	Interstate
14	IWCS	I 11 and Intermountain West Corridor Study
15	LOS	Level of Service
16	MAG	Maricopa Association of Governments
17	NDOT	Nevada Department of Transportation
18	NEPA	National Environmental Policy Act
19	NOI	Notice of Intent
20	NPS	National Park Service
21	Project Team	FHWA, ADOT, and their Consultant Team
22	Reclamation	US Bureau of Reclamation
23	SR	State Route
24	Study Area	I-11 Corridor Study Area
25	US	United States
26	USACE	US Army Corps of Engineers
27	USEPA	US Environmental Protection Agency
28	USFS	US Forest Service
29	USFWS	US Fish and Wildlife Service
30	VMRA	Vulture Mountains Recreation Area

31



This page intentionally left blank



1 ES1 EXECUTIVE SUMMARY

- 2 The Federal Highway Administration (FHWA) and Arizona Department of Transportation
- 3 (ADOT) are conducting the environmental review process for the Interstate 11 (I-11) Corridor
- 4 from Nogales to Wickenburg, Arizona. This Draft Tier 1 Environmental Impact Statement and
- 5 Preliminary Section 4(f) Evaluation (Draft Tier 1 EIS) has been prepared as part of this process
- 6 in accordance with the National Environmental Policy Act (NEPA) and other regulatory
- 7 requirements. FHWA is the Federal Lead Agency and ADOT is the local project sponsor under
- 8 NEPA. As the federal lead agency, FHWA is responsible for compliance with NEPA and related
- 9 statutes.

10 ES1.1 Project Background

- 11 The concept of a high-capacity, north-south interstate freeway facility connecting Canada and
- 12 Mexico through the western United States (US) has been considered for more than 20 years. It
- was initially identified as the CANAMEX trade corridor in the 1991 Intermodal Surface
- 14 Transportation Efficiency Act, established under the North American Free Trade Agreement in
- 15 1993, and defined by the US Congress in the 1995 National Highway Systems Designation Act
- 16 (Public Law 104-59). CANAMEX was designated as High-Priority Corridor #26 in the National
- 17 Highway System, recognizing the importance of the corridor to the nation's economy, defense,
- 18 and mobility.
- 19 This NEPA process builds upon the prior *I-11 and Intermountain West Corridor Study* (IWCS), a
- 20 multimodal planning effort completed in 2014 that involved ADOT, Nevada Department of
- 21 Transportation (NDOT), FHWA, Federal Railroad Administration (FRA), Maricopa Association of
- 22 Governments (MAG), Regional Transportation Commission of Southern Nevada (RTC), and
- 23 other key stakeholders. The IWCS identified the I-11 Corridor as a critical piece of multimodal
- 24 infrastructure that would diversify, support, and connect the economies of Arizona and Nevada.
- 25 In December 2015, the US Congress approved the Fixing America's Surface Transportation Act
- 26 (FAST Act), which is a 5-year legislation plan to improve the nation's surface transportation
- 27 infrastructure. The FAST Act formally designates I-11 as an interstate freeway throughout
- 28 Arizona, reinforcing ADOT's overall concept for I-11 that emerged from the IWCS study. This
- 29 Draft Tier 1 EIS is the next step in the continuum of project development activities for the I-11
- 30 Corridor between Nogales and Wickenburg.

31 ES1.2 Scope of this Draft Tier 1 EIS

- 32 FHWA is following a tiered environmental process, and a Tier 1 EIS will be completed during
- 33 this phase of study. The Tier 1 EIS process is an effective method for managing the NEPA
- 34 process across a large geographic area such as the I-11 Project Area. It allows the NEPA
- 35 process to move forward prior to the identification of funding and lays the groundwork for where
- 36 the corridor would be located.
- 37 A Tier 1 EIS provides a programmatic approach for identifying existing and future conditions and
- 38 evaluating the comprehensive effects of I-11 on the region. The decision made at the conclusion
- 39 of the Tier 1 EIS process will select either: (1) a 2,000-foot-wide Build Corridor Alternative that
- 40 would advance to further design and Tier 2 NEPA analysis or (2) the No Build Alternative. If a
- 41 Build Corridor Alternative advances, the process would require Tier 2 environmental studies to



2

3

4 5

6

7

determine the specific alignment of the I-11 Corridor. These studies would include more detailed design and traffic interchange locations, and they also would evaluate more specific project-level issues, such as individual property impacts and specific mitigation measures. **Figure ES-1** (Tier 1 versus Tier 2 Level of Detail) illustrates the difference in study approach between Tier 1 and Tier 2. Future Tier 2 environmental studies could occur as funding is available for further study and construction to address the construction of interim facilities prior to a full interstate facility or to implement I-11 in shorter independent phases.

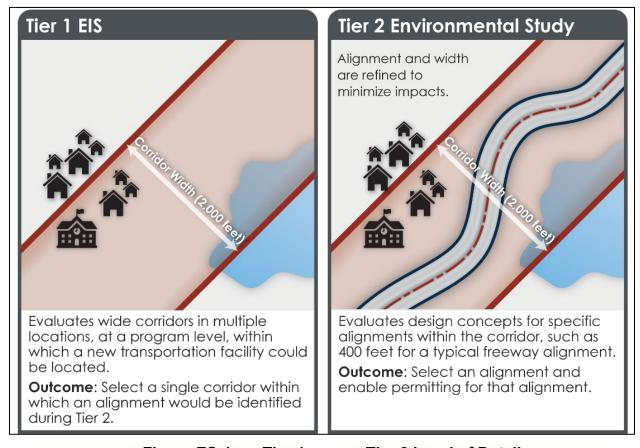


Figure ES-1 Tier 1 versus Tier 2 Level of Detail

- As I-11 is intended to extend from Mexico to Canada, highway, rail, and utilities may be located in the same corridor. The analysis in this Draft Tier 1 EIS considers available space within an assumed typical cross-section—space that may be used for rail or utility co-location if this
- infrastructure is implemented in the future. The planning for any future rail or utility infrastructure
- 12 co-located with I-11 would need to include a separate environmental review process.
- 13 This Draft Tier 1 EIS identifies a Recommended Alternative. Agency, Tribal, and public input on
- 14 the Draft Tier 1 EIS that is received during the public review period will be considered in
- determining the Preferred Alternative, which will be described in the Final Tier 1 EIS. Following
- 16 a 30-day review of the Final Tier 1 EIS, FHWA will issue a Record of Decision (ROD) that
- 17 presents the Selected Alternative, describes the basis for the decision, and provides
- 18 commitments and presents strategies to avoid and minimize environmental impacts.
- 19 Figure ES-2 (I-11 Tier 1 EIS Process) outlines the schedule for the key milestones in the NEPA
- 20 process.



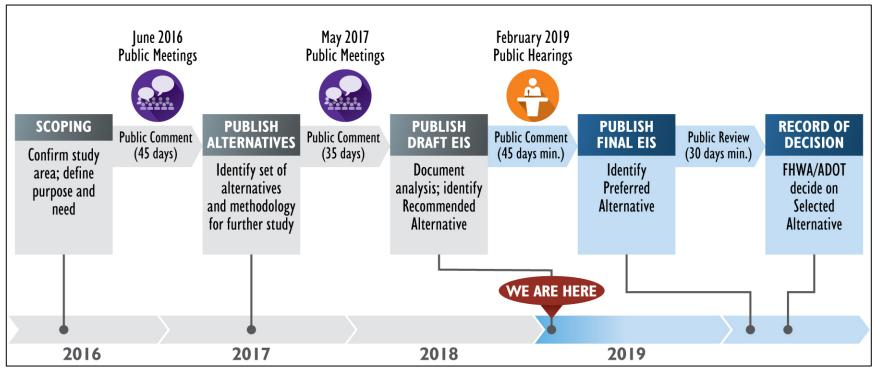


Figure ES-2 I-11 Tier 1 EIS Process



1 ES1.3 Project Study Area

- 2 This Draft Tier 1 EIS studies the I-11 Corridor in Arizona for approximately 280 miles between
- 3 Nogales and Wickenburg, as shown on **Figure ES-3** (I-11 Corridor Study Area). It examines
- 4 and evaluates the No Build Alternative as well as a 2,000-foot-wide Project Area for three Build
- 5 Corridor Alternatives within which the I-11 alignment could be located. The No Build Alternative
- 6 represents the existing transportation network plus the committed projects that are programmed
- 7 for funding.
- 8 The I-11 Corridor Study Area (Study Area) extends into five counties (Santa Cruz, Pima, Pinal,
- 9 Maricopa, and Yavapai); 13 municipalities (Nogales, Sahuarita, South Tucson, Tucson, Oro
- 10 Valley, Marana, Eloy, Casa Grande, Gila Bend, Goodyear, Buckeye, Surprise, and
- 11 Wickenburg); and two Tribal communities (Tohono O'odham Nation and Pascua Yaqui Tribe).
- 12 The initial Study Area boundary represented the outer limits of the range of feasible Build
- 13 Corridor Alternatives recommended for further study in the IWCS, as vetted through that study's
- 14 stakeholder team and public outreach process. Minor revisions were made to the boundary in
- response to input received during the scoping process that initiated the Tier 1 EIS in May 2016.
- 16 These refinements included widening the Study Area west of State Route (SR) 85 to allow a
- 17 wider range of alternatives to be considered in this area of sensitive environmental resources
- 18 associated with the Sonoran Desert National Monument, Gila River, and other topographical
- and hydrological constraints. The refinements also included extending the northern terminus to
- 20 the US 93/SR 71 intersection to allow a wider range of connectivity options into US 93. During
- 21 scoping, the southern boundary of the Study Area was confirmed as the I-19/SR 189
- 22 interchange in Nogales, where improvements to address the connection to the Sonora-Arizona
- border are planned.



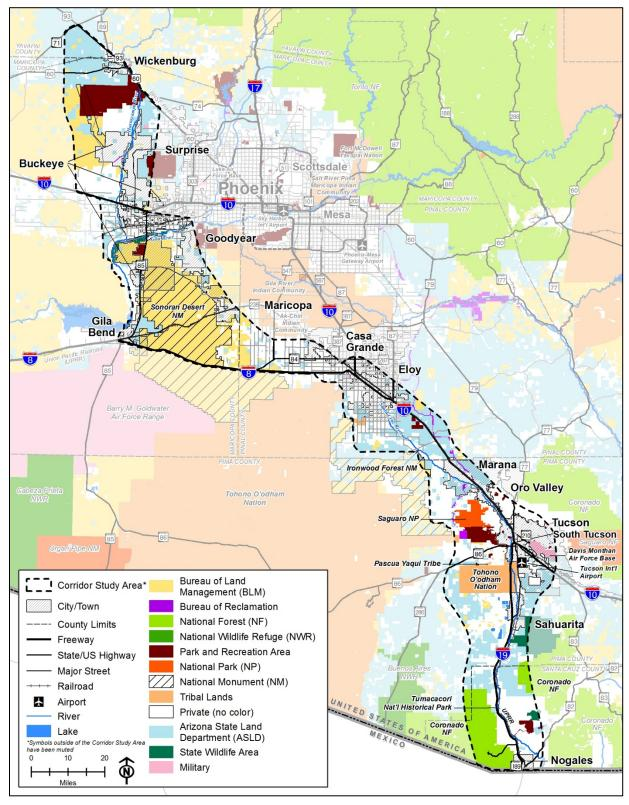


Figure ES-3 I-11 Corridor Study Area



1 ES1.4 Need for the Proposed Facility

- 2 The assessment of needs associated with I-11 from Nogales to Wickenburg builds upon the
- 3 IWCS and its accompanying Planning and Environmental Linkages document (NDOT and
- 4 ADOT 2014). Key transportation-related problems and issues in the Study Area were identified
- 5 based on a combination of previous studies and input from agency coordination and public
- 6 involvement during the I-11 Corridor Study scoping process. The problems, issues, and
- 7 opportunities identified in the Study Area include:
- Population and employment growth: High-growth areas need access to the highcapacity, access-controlled transportation network.
- **Traffic growth and travel time reliability:** Increased traffic growth reduces travel time reliability due to unpredictable freeway conditions that impede travel flows and hinder the ability to move people and goods around and between metropolitan areas efficiently.
- System linkages and regional mobility: The lack of a north-south interstate freeway link in the Intermountain West constrains trade, reduces access for economic development, and inhibits efficient mobility.
- Access to economic activity centers: Efficient freeway access and connectivity to major economic activity centers are required for operations in a competitive economic market.
- Homeland security and national defense: Alternate interstate freeway routes and regional route redundancy help alleviate congestion and prevent bottlenecks during emergency situations. These routes may be parallel or may generally serve the same major origin and destination points, with local or regional roads connecting the freeways.

22 ES1.5 Purpose of the Proposed Facility

- Given the need for greater connectivity and travel time reliability as population and employment continue to increase in the Study Area, the purpose of the I-11 corridor is to:
- Provide a high-priority, high-capacity, access-controlled transportation corridor to serve population and employment growth.
- Support improved regional mobility for people and goods to reduce congestion and improve travel efficiency.
- Connect metropolitan areas and markets in the Intermountain West to Mexico and Canada through a continuous high-capacity transportation corridor.
- Enhance access to the high-capacity transportation network to support economic vitality.
- Provide for regional route redundancy to facilitate efficient mobility for emergency evacuation and defense access.
- For additional information on the I-11 Purpose and Need, see **Chapter 1** (Purpose and Need) of the Draft Tier 1 EIS.



1

ES1.6 Alternatives Considered

2 ES1.6.1 Alternatives Analysis Process

- 3 FHWA and ADOT conducted a robust alternatives analysis process to identify an initial range of
- 4 corridor alternatives that meet the I-11 Purpose and Need, and screened those options to
- 5 determine a reasonable range of alternatives to carry forward for further analysis in this Tier 1
- 6 EIS.
- 7 The initial set of Corridor Options was identified within the Study Area based on several key
- 8 factors:
- 9 **Prior studies.** The 2014 IWCS encompassed a broad study area for the Intermountain 10 West region from Mexico to Canada. The purpose of the IWCS was to determine whether 11 sufficient justification exists for a new high-priority, high-capacity transportation corridor and 12 if so, to establish the likely potential routes, focusing on connections within Arizona and 13 Nevada. The recommendations of this study provided preliminary Corridor Options for this phase of study. In addition, state, regional, and local plans have considered the need and 14 15 potential location for major transportation facilities in Arizona, and these recommendations 16 also were incorporated into the initial set of possibilities.
- Input received during scoping from agencies, Tribes, and the public. The Study Area was presented for input during a scoping period, which included public meetings, in May and June 2016. The scoping period resulted in input on potential corridor location preferences, issues to be considered, and constraints or sensitive areas.
- **Technical Analysis.** The technical analysis considered both engineering and environmental factors. A software tool was used to map potential routes based on engineering design criteria, sensitive environmental resources, and topographical constraints. This analysis was meant to identify additional reasonable corridor alternatives that had not already been studied or recommended, and to validate or optimize previously suggested routes.

26 The Corridor Options that emerged from these sources were subject to a screening process that 27 was based on an established set of criteria: (1) the Purpose and Need for I-11; (2) general 28 engineering requirements; and (3) environmental considerations. Environmental considerations 29 included avoiding designated protected areas that may preclude implementation of I-11 or have 30 other fatal flaws (e.g., national parks and monuments, sovereign Tribal lands, designated 31 wilderness or critical habitat, and designated roadless areas). Environmental considerations 32 also included minimizing impacts in other areas that are considered sensitive but do not have 33 fatal flaws (e.g., floodplains and potential wetlands). As part of this process, the evaluation

- criteria and methodology were reviewed by the study's stakeholder partners (Cooperating
- 35 Agencies, Participating Agencies).
- 36 In May 2017, FHWA and ADOT presented the preliminary results of the screening process to
- 37 the public, cooperating and participating agencies, and Tribes at a series of agency and public
- information meetings. Based on the analysis and input, FHWA and ADOT eliminated certain
- 39 Corridor Options from further consideration. All remaining Corridor Options were retained for
- 40 further evaluation. The remaining Corridor Options provided the building blocks for the Build
- 41 Corridor Alternatives from Nogales to Wickenburg. This process is described in **Chapter 2**
- 42 (Alternatives Considered) of the Draft Tier 1 EIS, and also is documented in more detail in the
- 43 Alternatives Selection Report approved by ADOT in December 2017.



1 ES1.6.2 Alternatives Evaluated in this Tier 1 EIS

2 ES1.6.2.1 Build Corridor Alternatives

- 3 The Project Team assembled Corridor Options to create end-to-end alignments from Nogales to
- 4 Wickenburg and tested different combinations of them using the Arizona Statewide Travel
- 5 Demand Model to form alternatives that respond best to transportation needs. All Corridor
- 6 Options remaining after the screening process are represented in the end-to-end alternatives.
- 7 Corridor Options were slightly modified to better avoid constraints, such as Tribal land, or to
- 8 respond to engineering criteria. The Project Team added a connection to I-10 in Marana to form
- 9 a continuous route.
- 10 The Draft Tier 1 EIS evaluates three end-to-end Build Corridor Alternatives and a No Build
- Alternative, which are listed in **Table ES-1** (Corridor Options in Each Build Corridor Alternative)
- 12 and shown on **Figure ES-4** (Build Corridor Alternatives). They represent the range of viewpoints
- voiced during the study to date, from supporting the development of a new corridor to using
- 14 existing corridors as much as possible. The Options are organized by South, Central, and North
- 15 Sections for ease of organization; these sections are not relevant to phasing.

Table ES-1 Corridor Options in Each Build Corridor Alternative

Section	Purple Alternative	Green Alternative	Orange Alternative
Theme	Blend of new corridors and existing facilities	Primarily new corridors	Primarily existing facilities
	Α	A	Α
South Section	С	D	В
	G	F	G
	I1	12	Н
	12	L	K
Central Section	L	M	Q1
	N	Q2	Q2
	R	R	Q3
North Section	X	U	S
Total Alternative Length	271 miles	268 miles	280 miles
New Lane Miles	758	930	415

- 16 The detailed analysis in this Draft Tier 1 EIS considers both the end-to-end Build Corridor
- 17 Alternatives and the individual Corridor Options in a way that enables FHWA to recommend a
- 18 hybrid of the Build Corridor Alternatives, if appropriate, in this Draft Tier 1 EIS. FHWA and
- 19 ADOT could opt to combine components of the Build Corridor Alternatives into a hybrid (i.e., a
- 20 combination of Options from the Purple, Green, and Orange Alternatives) if the Tier 1 EIS
- 21 analysis suggests the hybrid would avoid, minimize, or mitigate adverse environmental impacts
- while still meeting the I-11 Purpose and Need.



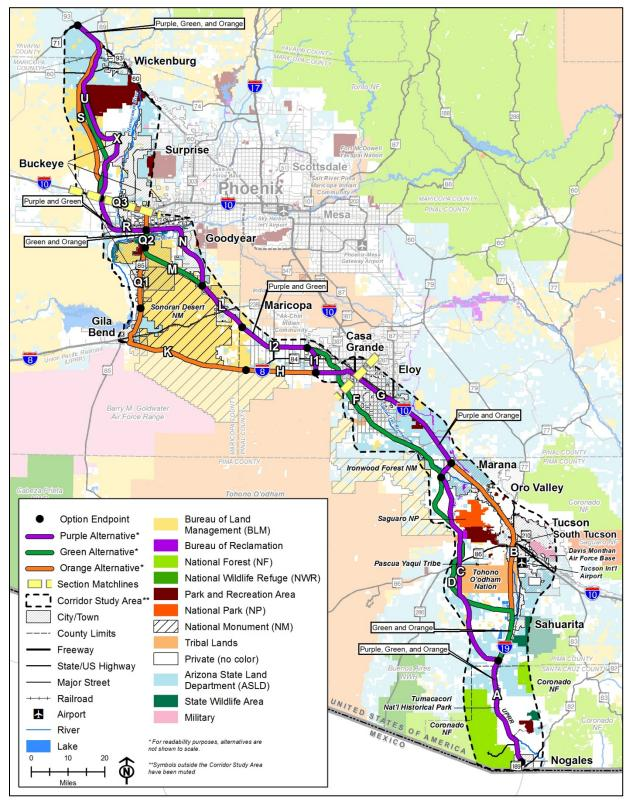


Figure ES-4 Build Corridor Alternatives



- 1 The Build Corridor Alternatives have several common features.
- Each Build Corridor Alternative is a 2,000-foot-wide corridor within which a future alignment would be located. Future Tier 2 studies would place the specific alignment of the I-11 facility somewhere within the 2,000-foot-wide corridor. A future I-11 facility is expected to be approximately 400 feet wide. The level of analysis for the Draft Tier 1 EIS is qualitative and programmatic, reflecting the broad definition of the corridor, while the future Tier 2 environmental review would consider specific alignments for more detailed review (Figure ES-1 [Tier 1 versus Tier 2 Level of Detail]).
- Specific interchange locations are not identified in this Draft Tier 1 EIS. However, the
 Arizona Statewide Travel Demand Model includes interchange assumptions based on
 current regional transportation plan networks that would warrant connections to a new high-capacity transportation facility. These potential interchange locations were considered in the
 analysis of indirect and cumulative impacts.
- All Build Corridor Alternatives would be implemented in phases, as discussed further in
 Chapter 6 (Recommended Alternative).

16 ES1.6.2.2 No Build Alternative

- 17 A No Build Alternative serves as a baseline for comparison to the Build Corridor Alternatives,
- 18 and is evaluated as a separate alternative in the Tier 1 EIS. The No Build Alternative represents
- 19 the existing transportation system along with committed improvement projects that are
- 20 programmed for funding (shown on **Figure ES-5** [No Build Alternative]). The No Build
- 21 Alternative would add new capacity to I-10 between Tucson and Casa Grande, and would
- convert US 93 to a four-lane divided highway for a short 3-mile segment through Wickenburg.
- 23 These programmed improvements are listed in the federally approved State Transportation
- 24 Improvement Program. Projects in this program are consistent with the statewide long-range
- 25 transportation plan and metropolitan transportation improvement programs. Under the No Build
- 26 scenario, travelers between Nogales and Wickenburg would use the existing corridors of I-19
- 27 and I-10 within the Study Area, along with a connection to Wickenburg via the Phoenix
- 28 metropolitan area, which could take many routes, depending on traveler preference (e.g.,
- 29 SR 101L, SR 202L, SR 303L, I-17, SR 74, and US 60).



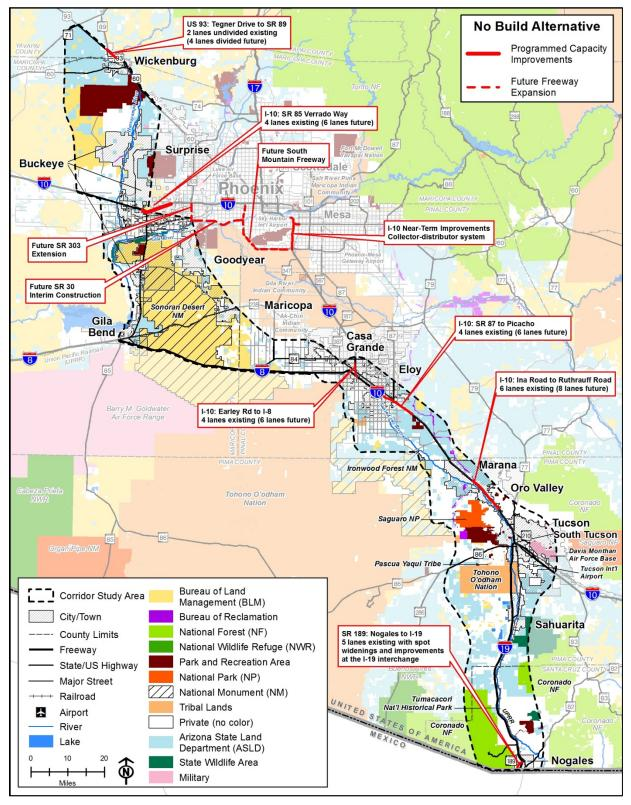


Figure ES-5 No Build Alternative



1 ES1.7 Summary of the Key Environmental Factors

- 2 Each alternative includes sensitive resource areas that were considered. **Chapter 3** (Affected
- 3 Environment and Environmental Consequences) of this Draft Tier 1 EIS analyzes the following
- 4 topic areas:
- 5 Land Use
- 6 Recreation
- Social Resources and Environmental Justice
- Economic Impacts
- 9 Historical, Archaeological, or Cultural Resources
- 10 Noise and Vibration
- Visual and Aesthetic
- 12 Air Quality
- 13 Hazardous Materials
- Geology, Soils, and Prime Farmlands
- Water Resources
- Biological Resources
- Construction-Related Impacts
- Unavoidable Adverse Impacts
- Indirect and Cumulative Effects
- 20 Since this is a Tier 1 EIS, the analysis primarily relies on existing data and considers a
- 21 2,000-foot-wide corridor within which an alignment may be located (the Project Area). Although
- 22 the specific alignment has not been determined, the analysis identifies the resources that are
- 23 present; characterizes the potential for impacts on these resources; broadly assesses the
- 24 potential to avoid, minimize, or mitigate impacts; and may identify programmatic-level mitigation
- 25 strategies. The Tier 1 EIS also identifies additional detailed analysis that would be needed
- 26 during the Tier 2 phase of the environmental review process.
- 27 A Preliminary Draft Section 4(f) Evaluation was prepared to comply with Section 4(f) of the US
- 28 Department of Transportation Act of 1966 (49 United States Code 303), hereinafter referred to
- 29 as "Section 4(f)," and its implementing regulations codified at 23 Code of Federal Regulations
- 30 (CFR) Part 774. Additional guidance was obtained from the revised FHWA Section 4(f) Policy
- Paper (FHWA 2012). As allowed by 23 CFR 774.7(e)(1), a Preliminary Draft Section 4(f)
- 32 Evaluation was determined to be the appropriate level of evaluation in light of the tiered EIS
- 33 approach. The Preliminary Draft Section 4(f) Evaluation, which is provided in Chapter 4
- 34 (Preliminary Draft Section 4(f) Evaluation), identifies properties that are afforded protection by
- 35 Section 4(f) and evaluates the potential use of these properties by the Build Corridor
- 36 Alternatives.
- 37 The tables in Section 3.2 (Summary of Key Environmental Impacts) provide a high-level
- 38 summary of the key environmental considerations of the No Build Alternative and the three Build
- 39 Corridor Alternatives. These summaries highlight location-specific considerations where there



- 1 are opportunities to avoid, minimize, and mitigate potential adverse impacts. These location-
- 2 specific considerations contributed to the identification of the Recommended Alternative.

3 ES1.8 Agency, Tribal, and Public Coordination and Outreach

- 4 Consultation and coordination are fundamental components of the NEPA process. ADOT and
- 5 FHWA have undertaken continuous outreach efforts throughout the scoping process,
- 6 alternatives development, and preparation of the Draft Tier 1 EIS document.

7 ES1.8.1 Key Milestones for Coordination and Outreach

- 8 The agency, Tribal, and public outreach component of the study is ongoing and seeks to
- 9 engage, inform, and receive input for consideration during the environmental review process.
- 10 The public is defined as those communities, elected representatives, interested stakeholders,
- businesses, civic organizations, and environmental justice populations with an interest in I-11.
- 12 Prior to scoping, approximately 50 "pre-scoping" meetings were conducted with federal, state,
- and local agencies as well as Tribes to enable small group discussions about critical issues,
- 14 needs, and concerns.
- 15 A Notice of Intent (NOI) to prepare a Tier 1 EIS for the I-11 Corridor was published in the
- 16 Federal Register on May 20, 2016. General information regarding the proposed action was
- 17 shared, along with notification of the scoping process and related meetings and input
- opportunities. As part of the NOI, FHWA, and ADOT invited all interested individuals,
- organizations, public agencies, and Native American Tribes to comment on the scope of the
- 20 Tier 1 EIS, including the I-11 Purpose and Need, the alternatives to be studied, the impacts to
- be evaluated, and the evaluation methods to be used. The formal scoping period spanned
- 45 days from publication of the NOI through July 8, 2016. The Scoping Summary Report
- 23 (Appendix G) documents the following activities that took place and the feedback received
- 24 during this period:
- Six public meetings were held in total, with one in Casa Grande, Buckeye, Nogales, Tucson, Marana, and Wickenburg, Arizona. The total number of attendees was 540.
- Three agency meetings were held in total, with one in Phoenix, Casa Grande, and Tucson,
 Arizona. The 47 attendees represented 23 agencies.
- Advertisements and public notifications were issued to advise interested parties on how to
 participate in scoping activities or provide comments.
- A study website provided background information and posted study updates. Individuals
 may submit comments, and all study documents will be posted.
- The total number of written comments received via email or online submittal, letter, or comment forms distributed at meetings was 834.
- 35 A second major set of agency and public information meetings was held in May 2017. The
- 36 purpose of these meetings was to provide an update on project progress, solicit input on
- 37 preliminary recommendations for alternatives to carry forward into the Tier 1 EIS, and continue
- 38 to collect information on key issues. Similar to the scoping meetings, these public meetings
- were conducted throughout the Study Area to gain an understanding of the unique concerns in
- 40 each area. The outreach during this period was intended to provide feedback on the initial
- 41 screening results that would be incorporated into the subsequent decision-making process, as
- 42 documented in the Alternatives Selection Report.





- 1 The feedback received during the public review period from April 28 through June 2, 2017, is
- 2 documented in the Agency and Public Information Meeting Summary Report (Appendix G).
- 3 During this period:
- Six public meetings in total were held, with one in Tucson, Marana, Nogales, Casa Grande, Wickenburg, and Buckeye, Arizona. The total number of attendees was 608.
- Four agency meetings in total were held, with one in Tucson, Marana, Casa Grande, and
 Avondale, Arizona. The 40 attendees represented 24 agencies.
- Advertisements, media interviews, radio broadcasts, social media posts, and other public notifications were issued to advise interested parties on how to participate in public meetings or provide comments.
- A study website was maintained and all meeting information was posted.
- Members of the public were able to view the alternatives and provide map-based comments;
 through an online comment tool.
- The total number of comments received via letter, email, comment form, online comment map tool, verbal transcription at a public meeting, or voicemail was 2,302.
- 16 FHWA and ADOT encourage and welcome public input throughout the NEPA process and will
- 17 continue to provide input feedback opportunities via an information phone line and the study
- website or by letter and email.
- 19 In November 2017, FHWA and ADOT invited a third-party, neutral facilitator, the US Institute for
- 20 Environmental Conflict Resolution (US Institute), to facilitate a discussion in Pima County
- 21 regarding the I-11 Tier 1 EIS, to augment the ongoing public involvement effort. Three
- 22 stakeholder engagement meetings were conducted between March and April 2018 to foster
- productive community conversations in Pima County to inform the decision-making process.
- 24 The US Institute prepared the report documenting these stakeholder meetings, which is
- 25 included as **Appendix H**.

26 ES1.8.2 Cooperating and Participating Agencies

- 27 FHWA and ADOT requested federal, state, and local agencies as well as Tribal governments to
- 28 participate in the environmental review process by inviting them to be a Cooperating Agency or
- 29 a Participating Agency under the NEPA guidelines.
- 30 Cooperating Agencies are, by definition in Title 40 CFR 1508.5 and 23 CFR 771.111(d), federal
- 31 agencies with jurisdiction by law or special expertise with respect to any environmental impact
- 32 involved in the study. Other agencies or Tribal governments of similar qualifications also may
- 33 qualify, if FHWA concurs. The following 10 agencies opted to be engaged as Cooperating
- 34 Agencies:
- Federal Aviation Administration (FAA)
- Federal Railroad Administration (FRA)
- National Park Service (NPS)
- US Army Corps of Engineers (USACE)
- US Bureau of Land Management (BLM)





- US Bureau of Reclamation (Reclamation)
- US Environmental Protection Agency (USEPA)
- US Fish and Wildlife Service (USFWS)
- US Forest Service, Coronado National Forest (USFS)
- Arizona Game and Fish Department (AGFD)
- 6 The Cooperating Agencies have met regularly (generally monthly) since 2016. FHWA and
- 7 ADOT provide updates on the study process, and discussion of project issues occurs at these
- 8 monthly and individual agency meetings. Cooperating Agencies also may review and comment
- 9 on the Draft Tier 1 EIS and other supporting documentation related to the I-11 corridor at these
- 10 meetings.
- 11 Sixty-seven agencies were invited to be a Participating Agency, and ultimately 51 opted to
- 12 participate as a Participating Agency. Participating Agencies, as defined in the Safe,
- 13 Accountable, Flexible, Efficient Transportation Equity Act: A Legacy for Users, can be federal,
- state, regional, county, or local agencies as well as Tribal governments that may have an
- interest in I-11. **Chapter 5** (Coordination and Outreach) includes a list of Participating Agencies.
- 16 Throughout the study process, meetings were conducted with Participating Agencies at project
- 17 milestones, as needed, or requested with individual agencies. Individual meetings were
- 18 conducted with individual agencies or Tribes as requested or in response to project issues.

19 ES1.8.3 Tribal Outreach

- 20 ADOT and FHWA are committed to maintaining government-to-government relations with
- 21 Native American Tribes for projects in which Tribes may have an interest. Tribal coordination
- 22 continues to be an integral part of this study. While Tribes have been invited to attend agency
- 23 and stakeholder meetings throughout the process (2016 Scoping and 2017 Agency and Public
- 24 Information Meetings as described above), a series of smaller meetings have been held with the
- 25 Ak-Chin Indian Community, Gila River Indian Community, Salt River Pima-Maricopa Indian
- 26 Community, Tohono O'odham Nation, Pascua Yaqui Tribe, and other Tribal governments that
- 27 requested individual meetings. Input received during these meetings has led to new data
- 28 sources, helped refine Corridor Options, and helped to achieve general consensus on the
- 29 direction of the study's findings to date. Typically, information is exchanged in person at the
- 30 meetings, but several formal Tribal resolutions have been submitted for the study record.
- 31 Tribal coordination meetings generally include elected officials and staff members from
- transportation, community development, planning and zoning, agriculture and natural resources,
- 33 and/or economic development. In addition, consultation activities in accordance with
- 34 Section 106 of the National Historic Preservation Act are ongoing, as described in Section 3.7
- 35 (Archaeological, Historical, Architectural, Cultural Resources).

36 ES1.8.4 Continuing Coordination and Outreach

- 37 The issuance of the Draft Tier 1 EIS initiates a 56-day public review and comment period. Within
- 38 this period, FHWA and ADOT will conduct public hearings to solicit comments on the Draft
- 39 Tier 1 EIS. All comments received will be reviewed and documented, and will be responded to
- 40 as part of the preparation of the Final Tier 1 EIS. Section ES1.10 below provides additional
- 41 information about the public review period.



1 ES1.9 Recommended Alternative

- 2 FHWA and ADOT evaluated alternatives to determine a recommendation for I-11 between
- 3 Nogales and Wickenburg by considering the following:
- How effectively does each alternative meet the I-11 Purpose and Need?
- What are the differentiating and substantive impacts?
- Can the impacts be avoided, minimized, or mitigated?
- 7 The Recommended Alternative represents the preliminary findings of FHWA and ADOT based
- 8 on the Draft Tier 1 EIS resource analyses and agency, Tribal, and public input to date. As
- 9 illustrated on Figure ES-6 (Tier 1 EIS Decision Steps), the Recommended Alternative is
- 10 presented for public review and comment as part of the Draft Tier 1 EIS. The subsequent Final
- 11 Tier 1 EIS will consider input received and will affirm or modify the Recommended Alternative in
- identifying a Preferred Alternative. Ultimately, the ROD will affirm a Selected Alternative.

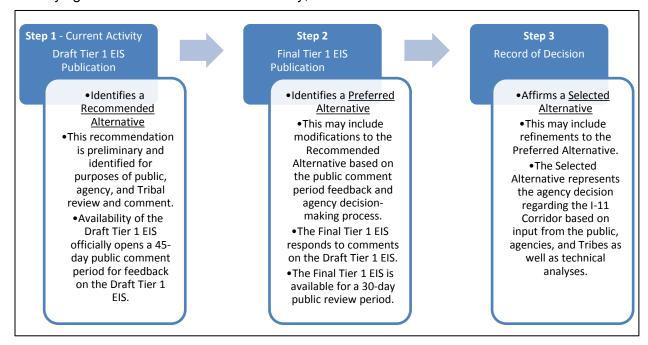


Figure ES-6 Tier 1 EIS Decision Steps

13 ES1.9.1 How effectively does each alternative meet the Purpose and Need?

- 14 The Project Team evaluated the proposed corridors for I-11 according to how they would meet
- 15 the I-11 Purpose and Need, using metrics the team developed for this analysis. The results of
- 16 this analysis are summarized below. Further detail is contained in Chapter 2 (Alternatives
- 17 Considered) and **Chapter 6** (Recommended Alternative).



1 ES1.9.1.1 Population and Employment Growth

- 2 The highest absolute and percentage growth in the Study Area is forecasted to occur by 2040 in
- 3 western Maricopa County (population growth of 259 percent, employment growth of
- 4 248 percent) and Pinal County (population growth of 80 percent, employment growth of
- 5 234 percent). The three Build Corridor Alternatives would improve infrastructure capacity in
- 6 those areas. The Purple and Green Alternatives would best serve areas of concentrated growth
- 7 (Casa Grande, Goodyear, Buckeye, and Wickenburg), whereas the No Build Alternative would
- 8 not appreciably expand service to meet projected demand. Under the No Build Alternative, the
- 9 rate of growth may contribute to increasing congestion and travel time reliability issues, and
- 10 exacerbate lack of connectivity as employment and commerce patterns shift, especially in the
- 11 Phoenix and Tucson metropolitan areas.

12 ES1.9.1.2 Traffic Growth and Travel Time Reliability

- 13 Both the Purple and Green Alternatives reduce 2040 travel time from Nogales to Wickenburg
- 14 compared to the No Build Alternative by an estimated 54 and 60 minutes, respectively. These
- 15 routes would attract or divert traffic from existing roadways. This traffic diversion to the Purple
- and Green Alternatives would reduce congestion and improve travel time reliability on existing
- 17 roadways. The Orange Alternative reduces 2040 travel time from Nogales to Wickenburg by
- 18 31 minutes. The Orange Alternative provides the longest end-to-end 2040 travel time primarily
- due to the fact that it has the longest travel distance of the three Build Corridor Alternatives.
- 20 Under both the Purple and Green Alternatives, I-11 would achieve level of service (LOS) C or
- 21 better throughout the corridor. For Option B, co-locating I-11 with existing facilities would require
- 22 additional capacity on the following highway segments in order to achieve LOS C in rural areas
- and LOS D in urban areas (see **Appendix E1** [Conceptual Drawings]):
- I-19 from Sahuarita to I-10
- I-10 from I-19 to the Pima/Pinal county line
- SR 85 from the Gila River to I-10
- I-10 from SR 85 to 355th Avenue
- 28 Through the urban Tucson area, this translates to a need for two to three additional lanes in
- 29 each direction under the Orange Alternative.

30 ES1.9.1.3 System Linkages and Regional Mobility

- 31 A key purpose of the I-11 system linkage is to support efficient commercial and trade traffic. The
- 32 three Build Corridor Alternatives would create a high-capacity transportation connection from
- 33 Mexico to the I-11 improvements north of Wickenburg along US 93 and into Nevada. Under the
- 34 No Build Alternative, there would be no continuous high-capacity transportation connection
- between I-10 in Buckeye and US 93 in Wickenburg. Modeling for 2040 conditions suggests that
- 36 the Purple Alternative could attract the highest increase in automobile and truck (trade-related)
- vehicle miles traveled (VMT) over the No Build Alternative.

38 ES1.9.1.4 Access to Economic Activity Centers and Tourist Attractions

- 39 The interstate highway system plays a critical role in connecting and providing access to
- 40 employment hubs within the broader population base. The Purple and Orange Alternatives best





- 1 serve existing and emerging economic activity centers within the Study Area. Most existing and
- 2 several emerging centers are located along the I-10 corridor, as good transportation access is a
- 3 key asset to major industries. However, continued growth and congestion on existing interstate
- 4 facilities could eventually hinder accessibility. Figure ES-7 (Economic Centers 2040) illustrates
- 5 the current and emerging economic centers, for horizon year 2040, within the Study Area.

6 ES1.9.1.5 Homeland Security and National Defense

- 7 Congestion on I-10 and existing interstate freeways and state routes may prevent efficient and
- 8 safe emergency evacuation and defense access. Regional route redundancy, including
- 9 alternate interstate freeway routes, would facilitate efficient mobility, alleviate congestion, and
- 10 prevent bottlenecks during emergencies and incidents. The metric for evaluating this element of
- 11 the I-11 Purpose and Need is whether the alternative provides an alternate high-capacity
- 12 interstate route where one does not existing already. Both the Purple and Green Alternatives
- 13 respond to this need best in the South and Central Sections, where these alternatives are
- 14 composed primarily of new corridors. The primary difference between the Purple and Green
- 15 Alternatives is in Pinal County, where the Green Alternative includes a new corridor (Option F),
- while the Purple Alternative calls for co-location with I-10 (Option G).
- 17 None of the Build Corridor Alternatives performs well according to this metric in southern Santa
- 18 Cruz County, where use of I-19 is the only Build Corridor Alternative. In the North Section, all
- 19 Build Corridor Alternatives represent a new interstate transportation corridor where there is
- 20 currently no high-capacity transportation facility.
- 21 The No Build Alternative would not provide an alternative regional route and would not address
- 22 homeland security, national defense, or incident management needs.

23 ES1.9.2 Recommended Alternative Identified

- 24 FHWA and ADOT identified a Recommended Alternative that best meets the I-11 Purpose and
- 25 Need while minimizing the potential for adverse impacts. The Recommended Alternative is
- 26 based primarily on the Purple and Green Alternatives, but it is a hybrid alignment (i.e., a
- 27 combination of Corridor Options from the Build Corridor Alternatives) in an effort to reduce or
- 28 avoid adverse effects. Table ES-2 (Recommended Alternative) lists the Corridor Options that
- 29 comprise the Recommended Alternative, which is illustrated on Figure ES-8 (Recommended
- 30 Alternative). A comprehensive analysis of the differentiating and substantive impacts is included
- 31 in **Chapter 6** (Recommended Alternative).



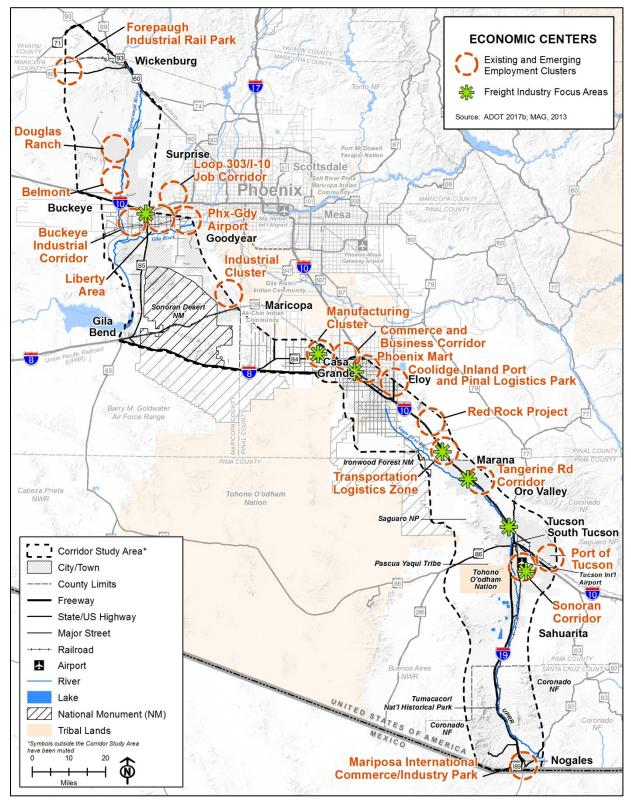


Figure ES-7 Economic Centers 2040



Table ES-2 Recommended Alternative

Option	Build Corridor Alternative	Description	Summary Rationale for Recommendation
A	Common to All Build Corridor Alternatives	From Nogales to Sahuarita, I-11 would be co-located with I-10 and I-19.	Option A provides access to high-growth areas, achieves LOS C throughout the I-11 corridor, and serves key economic centers while avoiding impacts to sensitive environmental resources.
D, with Central Arizona Project (CAP) Design Option	Green Alternative	From Sahuarita to Marana, I-11 would follow a new transportation corridor west of Tucson that uses a design option parallel to the CAP canal. It also includes a connection to I-10 in Marana.	Option D is part of an end-to-end alternative that reduces travel time between Nogales and Wickenburg compared to the No Build Alternative and achieves LOS C or better throughout the I-11 Project Area. It attracts/diverts traffic from existing roadways. Option D provides an alternate regional route to I-10, facilitating efficient mobility for emergency evacuation and defense access. It avoids non-mitigatable impacts to communities as well as historic districts and structures (Section (4f) resources) in downtown Tucson. The CAP Design Option and a number of additional mitigation strategies were developed to address impacts to the Tucson Mitigation Corridor.
F	Green Alternative	From Marana to Casa Grande, I-11 would follow a new transportation corridor west of I-10. It connects to I-8 and extends north along Chuichu Road.	Option F is part of an end-to-end alternative that reduces travel time between Nogales and Wickenburg compared to the No Build Alternative and achieves LOS C or better throughout the I-11 Project Area. It provides an alternate regional route that will provide access to planned growth areas and serve key economic centers in Marana, Eloy, and Casa Grande. Option F will attract/divert traffic away from existing roadways. It is consistent with local and county-level planning and commits to mitigation measures to minimize impacts of new alignment on floodplains.



Table ES-2 Recommended Alternative (Continued)

Option	Build Corridor Alternative	Description	Summary Rationale for Recommendation
I2, L, N, and R	Purple and Green Alternatives	From Casa Grande in western Pinal County to Buckeye in western Maricopa County, I-11 would follow a new transportation corridor: Option I2 extends west along Barnes Road, then heads northwest towards Goodyear Option L is parallel to the Sonoran Desert National Monument and is co- located with a portion of the proposed Hassayampa Freeway Option N follows the proposed SR 303L south extension and the proposed SR 30 Option R crosses SR 85 and then veers north to intersect I-10 near 363 rd Avenue	Options I2, L, N, and R comprise a new corridor that is an alternate regional route in an area where there are no high-capacity transportation facilities. It provides access to planned growth areas and serves key economic centers in western Maricopa and Pinal Counties. The new corridor reduces travel time for long-distance traffic from Nogales to Wickenburg, achieves LOS C throughout the I-11 Project Area, and effectively attracts/diverts traffic from existing roadways. It is consistent with local and county level plans. The Recommended Alternative includes mitigation strategies developed to address the impacts of a new Gila River crossing.
Hybrid Option U/X	Purple and Green Alternatives	From western Maricopa County to Wickenburg, I-11 would follow a new transportation corridor which is a hybrid of the Purple and Green Alternatives: Option U extends north from I-10 for approximately 15 miles Approximately 5 miles south of the Vulture Mountains Recreation Area (VMRA), the Recommended Alternative transitions from Option U to Option X. Option X follows an existing transmission line corridor through the VMRA north to US 93.	Hybrid Option U/X is a new corridor that provides an alternate regional route and access to planned growth areas, reduces travel time for long-distance traffic between Nogales and Wickenburg, and meets LOS C throughout the I-11 Project Area. It will effectively attract/divert traffic from existing roadways and serve key economic centers in the Hassayampa Valley and western Maricopa County. It is consistent with local land use and transportation plans and includes measures to mitigate impacts to VMRA.



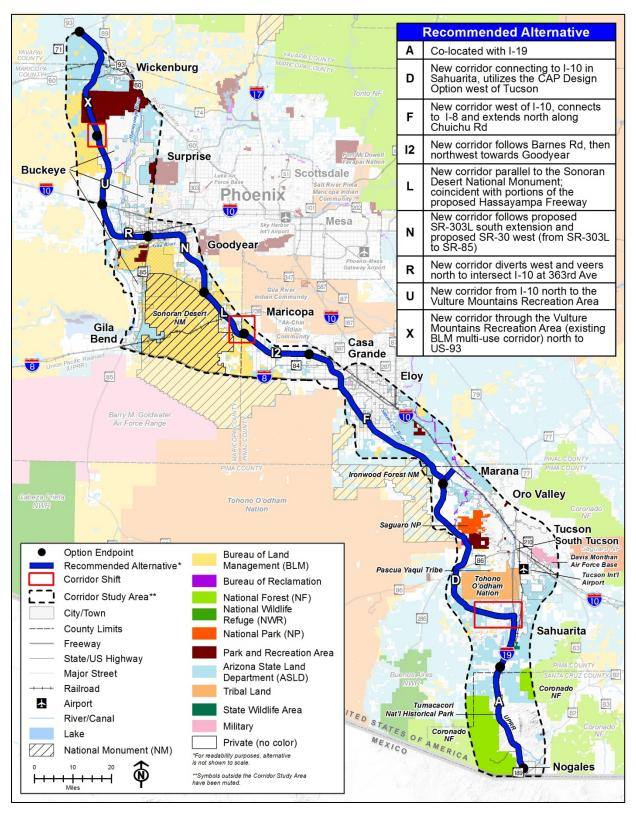


Figure ES-8 Recommended Alternative



1 ES1.9.3 Mitigating Potential Impacts

- 2 In addition to intentionally avoiding national monuments, national parks, wilderness areas, and
- 3 Tribal lands, the Recommended Alternative includes mitigation measures such as:
- Avoiding or minimizing impacts to wildlife linkage areas
- Wildlife crossings and fencing, specifically 7 crossings in Avra Valley near the TMC
- Minimizing construction footprint through quality Pima pineapple cactus, other Endangered
 Species habitat, and the TMC
- Prohibiting interchanges in Avra Valley between West Snyder Hill and West Manville roads
- Minimizing construction footprint on Gila River and the Santa Cruz River
- Avoiding or minimizing impacts to parks, recreations areas, wildlife refuges, and historic
 resources (Section 4f resources), with the exception of the TMC
- Minimizing fugitive light impacts on dark skies
- Landscape designs to minimize visual impacts
- Maintaining local connectivity across I-11

15 ES1.10 Next Steps

- 16 This Draft Tier 1 EIS was issued to solicit input on the Build Corridor Alternatives and the
- 17 Recommended Alternative from agencies, Tribes, and the public. Comments received on this
- Draft Tier 1 EIS during the public review period will be used to inform a Preferred Alternative
- and prepare a Final Tier 1 EIS. All responses to comments will be documented in the Final
- 20 Tier 1 EIS.
- 21 The next step in the I-11 Corridor NEPA process is the development of a Final Tier 1 EIS. After
- 22 considering all of the comments received, FHWA and ADOT will identify a Preferred Alternative
- 23 in the Final Tier 1 EIS that may affirm or modify the Recommended Alternative. A preliminary
- 24 phased implementation plan will be included in the Final Tier 1 EIS. The public issuance of the
- 25 Final Tier 1 EIS with a Preferred Alternative will initiate a 30-day public review period.
- 26 Following a 30-day public review period for the Final Tier 1 EIS, FHWA will issue a ROD that
- 27 presents a Selected Alternative, describes the basis for the decision, and provides strategies to
- 28 avoid and minimize environmental impacts. Because this is a Tier 1 NEPA document, mitigation
- 29 measures in the ROD represent commitments that shall be implemented in Tier 2 projects within
- 30 the I-11 corridor.
- 31 If a Build Corridor Alternative is the Selected Alternative, it would be further evaluated and
- refined during future Tier 2 studies. During Tier 2 studies, it is anticipated that phased near-term
- projects or segments would be further developed as independent projects based on the phased
- 34 implementation plan presented in the Final Tier 1 EIS. Tier 2 NEPA documents would include
- 35 site-specific, quantitative analysis of effects and provide avoidance, minimization, and mitigation
- 36 measures tailored for each project. The specific class of NEPA analysis for a logical Tier 2
- 37 segment would be defined based on the nature of the project and as determined by the lead
- 38 agency. Continuing coordination with the Tribes, public, and agencies would occur prior to and
- 39 during Tier 2, project-level analysis.
- 40 If the No Build is selected, no project would occur.



This page intentionally left blank